2018 REGIONAL STORMWATER



0

PIPE WAS PATCHED YEARS AGO AND ALLOWED FOR INSUFFICIENT FLOW , ALSO PONDING BY BASIN BECAUSE ORIGINAL BASIN WAS SET TO HIGH.

PROBLEM

SUNRISE DRIVE




























PROBLEM


GUARDRAIL POST WAS DRIVEN THROUGH PIPE , CAUSING EROSION


22 SNAKE RIVER ROAD















PROBLEM

POND OVERFLOW WATER FROM ABOVE CAUSING MAJOR EROSION, WITH NO SYSTEM BELOW TO CONVEY THE WATER

RIDGEVIEW ACCESS ROAD




































POUND LANE SADDLE CLUB


PROBLEM


WATER FROM ROADWAY PONDING AND FLOODING ADJACENT PROPERTY, WITH NO STORM SYSTEM IN PLACE.






















PROBLEM

WATER FROM ROADWAY WAS FLOODING ADJACENT PROPERTIES WITH NO STORM SYSTEM IN PLACE.

16TH AND POPLAR
































FAIRGROUNDS MUD SLIDE



DRAIN-GRATE BECAME CLOGGED WITH DEBRIS AND WATER WAS NOT ABLE TO FLOW INTO STORM SYSTEM.

PROBLEM

















SWEEPING TOTALS 2018





